

SITE ID: AP-6B-A-WILSON RD-C&D						
CATEGORY 1 - WILSON ROAD		POSTED SPEED, km/h	50			
ANTICIPATED AADT, VEH / DAY	NA ANTICIPATED SADT, VEH / DAY					
NOTE: TRAFFIC DATA IS SOURCED FROM CITY OF CHILLIWACK						
TCP NUMBER 01-132		283-S6-M002-HS-PLN-0369				
DURATION OF WORK	LONG					
RISK ASSESSMENT REVISION	SEE APPENDIX F					
OVERLAPPING STRATEGY DOCUMENT	OVERLAPPING WORK ZONE PROCEDURE DOCUMENT					
	(01-13283-SG-M002-GN-PRO-0001 R0)					

DYNAMIC MESSAGE SIGN SEQUENCE*						
CYCLE 1			CYCLE 2			
PHASE 1 (3 SEC)	PHASE 2 (3 SEC)	>REPEAT>	PHASE 1 (3 SEC)	PHASE 2 (3 SEC)		
CONSTRUCTION	PREPARE		CONSTRUCTION	PREPARE		
ZONE	ТО		ZONE	ТО		
AHEAD	STOP		AHEAD	STOP		

D

## **GENERAL NOTES:**

- PIPELINE AND ACCESS LOCATIONS TO BE CONFIRMED ON SITE BY THE CONTRACTOR. TRAFFIC CONTROL MEASURES SHALL BE LAID OUT FROM THE EDGE OF THE ACCESS.
- ALL SIGNS SHALL MEET BC MINISTRY OF TRANSPORTATION AND INFRASTRUCTURE (BC MOTI) SPECIFICATIONS FOR STANDARD HIGHWAY SIGN MATERIALS, FABRICATION, SUPPLY, INSTALLATION AND MAINTENANCE. CONTRACTOR IS TO NOTIFY THE TRAFFIC ENGINEER IF TRAFFIC CONTROL MEASURES OVERLAP WITH ADJACENT ACCESS MANAGEMENT PLAN.
- CONTRACTOR TO COVER ALL EXISTING CONFLICTING REGULATORY SIGNS WHEN THIS TRAFFIC CONTROL LAYOUT IS IMPLEMENTED AND ACTIVE.
- 4. CONTRACTOR TO PLACE SIGNS SUCH THAT DRIVEWAY ACCESSES AND ROAD CROSSINGS ARE NOT IMPACTED.
- 5. FOR CONSTRUCTION TIMING AND DURATION, REFER TO THE PERMIT OF THIS LOCATION. THE KEY WORK ACTIVITIES WILL INCLUDE, BUT NOT LIMITED TO, EQUIPMENT MOBILIZATION, MATERIAL STAGING, PIPELINE AND PUMP STATION CONSTRUCTION AND EQUIPMENT DEMOBILIZATION. REFER TO THE TRAFFIC AND ACCESS CONTROL MANAGEMENT PLAN (TACMP) FOR GENERAL RESTRICTIONS, SPECIAL EVENTS, AND OTHER CONDITIONS ASSOCIATED WITH EACH SITE.
- 5. THE CONSTRUCTION TRAFFIC WILL COMPOSE OF TRUCKS HAULING EQUIPMENT AND MATERIALS AS WELL AS CREW TRANSPORT TO ACCESS TO/FROM THE WORKS. THE ESTIMATED VOLUME (REFER TO PERMIT) MAY RESULT IN MINOR REDUCTION OF SPEED UP TO 30km/h, AND OR TEMPORARY STOPPING WITH AVERAGE DELAY LESS THAN 5 MINUTES, AND NO LONGER THAN 15 MINUTES.
- THE SPEED USED FOR THE TRAFFIC CONTROL MEASURES IS AS PROVIDED BY THE CONTRACTOR. CONTRACTOR TO CONFIRM ON SITE.
- IN TIMES OF MINIMAL ACTIVITY AT ANY PERMANENT ACCESS, ADVANCE WARNING TRUCK TURNING (W-317) SIGNS AND OTHER SUPPLEMENTAL SIGNS AS REQUIRED BY THE MINISTRY REPRESENTATIVE ARE TO BE ERECTED ON EITHER SIDE OF THE ACCESS IN ACCORDANCE WITH THE LATEST VERSION OF THE MINISTRY OF TRANSPORTATION AND INFRASTRUCTURE MANUAL OF STANDARD TRAFFIC SIGNS AND PAVEMENT MARKINGS, AND IN COMPLIANCE WITH ACCESS MANAGEMENT PLANS SPECIFIC TO EACH LOCATION, AS ACCEPTED BY THE MINISTRY.
- 9. IN TIMES OF MINIMAL ACTIVITY AT ANY TEMPORARY ACCESS, ADVANCE CONSTRUCTION TRUCK TURNING (W-172) SIGNS AND OTHER SUPPLEMENTAL SIGNS AS REQUIRED BY THE DESIGNATED DISTRICT OFFICIAL ARE TO BE ERECTED ON EITHER SIDE OF THE ACCESS IN ACCORDANCE WITH THE LATEST VERSION OF THE MINISTRY OF TRANSPORTATION AND INFRASTRUCTURE MANUAL OF STANDARD TRAFFIC SIGNS AND PAVEMENT MARKINGS, AND IN COMPLIANCE WITH ACCESS MANAGEMENT PLANS SPECIFIC TO EACH LOCATION, AS ACCEPTED BY THE MINISTRY.
- 10. CONTRACTOR IS RESPONSIBLE FOR PLACING CONSTRUCTION WARNING SIGNS (C-018-1A, C-029) ALONG ALL SIDE STREET APPROACHES WITHIN THE CONSTRUCTION SIGNAGE LIMITS OF THE ACCESS, AS NEEDED.
- 11. THIS TRAFFIC CONTROL SETUP IS TO BE USED DURING DAYLIGHT HOURS. FOR NIGHT OPERATIONS OR TRAFFIC CONTROL SETUP IN THE HOURS OF DARKNESS AS PER THE HOURS OF THE APPROVED PERMIT/H1080, THE FOLLOWING IS REQUIRED TO CONFORM WITH THE MINISTRY'S REQUIREMENTS PER THE BC MoTI TRAFFIC MANAGEMENT MANUAL FOR WORK ON ROADWAYS (TMM):
- a) OVERHEAD LIGHTING SHALL BE USED TO ILLUMINATE THE WORK ACTIVITY AREA, EQUIPMENT CROSSINGS, AND OTHER POTENTIALLY HAZARDOUS AREAS.
- b) TCP APPAREL AND EQUIPMENT SHALL COMPLY WITH THE TMM REQUIREMENTS (INCLUDING ILLUMINATED BATONS).
- c) TMM RETROREFLECTIVE STANDARDS AND INSPECTION REQUIREMENTS FOR ALL TRAFFIC CONTROL DEVICES MUST BE MET.
- d) ALL THE DETAILS AND PROCEDURES ASSOCIATED WITH AUTOMATED FLAGGER ASSISTED DEVICE (AFAD) SHALL BE COMPLIANT WITH SECTION 407 OF THE TMM 2020.
- e) THE AFAD SHALL BE ILLUMINATED WITH OVERHEAD LIGHTING AS PER TMM SECTION 4.7.2 AND 7.9.
- 12. CONTRACTOR TO RESTORE THE ROAD TO ORIGINAL CONDITION AFTER PIPELINE CONSTRUCTION.
- 13. APPENDIX F OF TRAFFIC CONTROL PLAN DETAILS: A) RISK ASSESSMENT, B) AFAD (AUTOMATED FLAGGER ASSISTED DEVICE) AND TCP REQUIREMENTS AND OPERATIONS PER WORKSAFE BC PART 18 OHSR, C) THE ENVIRONMENTAL TRAFFIC RISKS SPECIFIC TO THIS SITE.
- 14. SIGHT DISTANCE SPECIFIC TO THE SITE IS DETAILED UNDER DRIVER SIGHT DISTANCES 2.1 SITE FACTORS (RISK ASSESSMENT) AND IN APPENDIX F.
- 15. THERE WILL NOT BE ANY STORAGE OF MATERIALS WITHIN THE ROADWAY IN THE CLEAR ZONE (UNLESS APPROVED BY EOR) THAT IMPEDE THE SIGHT LINES AT THE ACCESS POINT.
- 16. WHEN TWO OR MORE ACTIVE ACCESS POINTS ARE IN CLOSE PROXIMITY TO EACH OTHER, THE SIGN SET UP AND TRAFFIC CONTROL WILL COMPLY WITH OVERLAPPING TRAFFIC CONTROL STRATEGY AS PER SECTION 2.5 WORK ZONES IN CLOSE PROXIMITY IDENTIFIED.
- 17. THE CONTENT OF THIS DRAWING REPRESENTS INFORMATION GATHERED AT THE TIME OF ITS DEVELOPMENT. THE WORK ZONE WILL BE REVIEWED AT THE TIME OF IMPLEMENTATION AND, IF THERE ARE SIGNIFICANT CHANGES OR ITEMS NOT CONSIDERED PROPERLY, THE DRAWING AND THE HAZARD ASSESSMENT WILL BE UPDATED ACCORDINGLY.

LIST OF DRAWINGS				
	NO.	TITLE		
	6B-A-WILSON-C&D_P1	TRAFFIC CONTROL LAYOUT PLAN COVER SHEET		
	6B-A-WILSON-C&D_P2	TRAFFIC CONTROL LAYOUT PLAN		

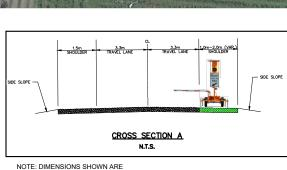
PERMIT TO PRACTICE	SEAL:		REVISIONS	SCALE:	NOT TO	O SCALE		TIT	
		0	ISSUED FOR IMPLEMENTATION	JAN 06-23	NOT IC				
WATT CONSULTING GROUP LTD		1	ISSUED FOR IMPLEMENTATION	JAN 12-23	DESIGNED:	DRAWN:	CHECKED:	APRVD:	
SIGNATURE		2	ISSUED FOR IMPLEMENTATION	JAN 17-23	PN	PN	KM	KM	
		3			DESIGN VEHICLE:		DESIGN SPEED:		<u> </u>
DATE		4					50k	m/h	
		5			PROJECT NO:		DRAWING NO:		1
PERMIT NUMBER: 1001432		6			3431.B01		6B-A-WILSON-C&D_P		
ENGINEERS & GEOSCIENTISTS BRITISH COLUMBIA	7	7			DATE:		REVISION:		1
		8			JAN 06, 2023		2		

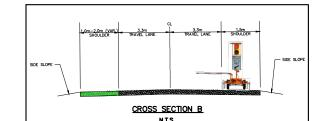




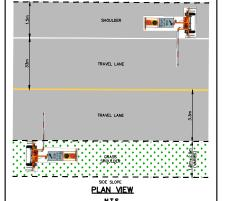
Calgary, Edmonton, Lloydminster,
Okanagan, Vancouver, Victoria
WATTCONSULTINGGROUP.COM

<sup>\*</sup>PDMS MESSAGE MAY BE MODIFIED PER SITE CONDITIONS






NOTE: DIMENSIONS SHOWN ARE



PERMIT TO PRACTICE	SEAL:	REVISIONS	0 1	8.75m 3	7.5m		TI	
		0 ISSUED FOR IMPLEMENTATION JAN 06-23			1:1	1,500		
WATT CONSULTING GROUP LTD		1 ISSUED FOR IMPLEMENTATION	JAN 12-23	DESIGNED:	DRAWN:	CHECKED:	APRVD:	1
SIGNATURE		2 ISSUED FOR IMPLEMENTATION	JAN 17-23	PN	PN	KM	KM	
		3		DESIGN VEHICLE:		DESIGN SPEED:		1
DATE		4				50k	km/h	
		5		PROJECT NO: 3431.B01  DATE: JAN 06, 2023		DRAWING NO: 6B-A-WILSON-C&D_		P2
PERMIT NUMBER: 1001432		6						
ENGINEERS & GEOSCIENTISTS		7				REVISION:		1
BRITISH COLUMBIA	l [	8				2		







Calgary, Edmonton, Lloydminster, Okanagan, Vancouver, Victoria WATTCONSULTINGGROUP.COM